TOWN OF WATERBURY ZONING PERMIT APPLICATION

Please provide all of the information requested in this application.

Date:	Application #:
Fees Paid:	+ \$15 recording fee =
Parcel ID #;	
Тах Мар #:	THE SECOND SECTION OF THE SECOND SECTION OF THE SECOND SECTION OF THE SECOND SECTION SECOND S

Read the Zoning Regulations and familiarize yourself with the requirements. Failure to provide all the required information will delay the process of this application. Based upon the nature of the project you may need to submit additional information. For instructions on how to fill out this form please refer to the *Zoning Permit Application Instructions & Fee Schedule* available on the municipal website or at the municipal offices. Submit one copy of the completed application and a check payable to the *Town of Waterbury* according to the zoning fee schedule. For questions about the permit process, please contact the Zoning Administrator at 802-244-1018.

please contact the Zoning Administrator at 802-	244-1018.
CONTACT INFORMATION	
APPLICANT	PROPERTY OWNER (if different from Applicant)
Name: 102 So. Main, LLC (c/o Rich Gard	dner) Name: SAME AS APPLICANT
Mailing Address: P.O. Box #200	Mailing Address:
Colchester, VT 05446	
Home Phone: 802-861-6236	Home Phone :
Work/Cell Phone: 802-373-7527	Work/Cell Phone:
Email: rich@livingvermont.com	Email:
PROJECT DESCRIPTION	CHECK ALL THAT APPLY:
Physical location of project (E911 address): 102	□ Single-raining Dweining
Lot size: 0.66 acres Zoning District: Villa	ge Mixed Use Residential Two-Family Dwelling Multi-Family Dwelling
Existing Use: 2 milti-family units Proposed Us	se: 9 multi-family units (total)
Brief description of project: Re-developmen	t of 102 South Main Street, Residential Building Addition
retaining the existing structure with two	(2) multi-family units and Comm./ Industrial Building Addition
adding seven (7) new attached multi-fa	mily units.
	□ Accessory Apartment □ Porch / Deck / Fence / Pool / Ramp
Cost of project: \$ 800,000 Estimated	I start date: 11/1/2022 Development in SFHA (including
Water system: Municipal Waste wa	ter system: Municipal repairs and renovation)
EXISITING PRO	POSED USE
Square footage: 1,500 Height: ~ 20 ft Squa	re footage: Height: <u>< 35 ft</u>
Number of bedrooms/baths: 4-bed total Num	ber of bedrooms/bath: 20-bed total
	parking spaces: 13
Setbacks: front: 40 ft Setba	acks: front: 40 ft OTHER
:(1.15 J. 17)	: 25 ft / 25 ftrear: 50 ft Subdivision (# of Lots:)
ADDITIONAL MUNICIPAL PERMI	TS REQUIRED: □ Boundary Line Adjustment (BLA) □ Planned Unit Development (PUD)
□ Curb Cut / Access permit □ E911 Address F ■ Water & Sewer Allocation □ none of the abo	- U I diking Lot

[Additional State Permits may also be required]

□ Other

SKETCH PLAN

Please include a sketch of your project, drawn to scale, with all required measurements - see Zoning Permit Application Instructions. You may use the space below or attach separate sheets. For plans larger than 11"x17" please provide a digital copy (pdf. file format) in addition to a paper copy.

S	E	E	A	Т	Т	A	С	Н	E	D					
												====			
-															
															-
			under												

The undersigned hereby applies for a Zoning Permit for the use described in this application to be issued on the basis of the representations made herein all of which the applicant swears to be complete and true.

| o/24/27 |
| date | | o/24/72 |
| Property Owner Signature | date | date | date |
| Description of the use described in this application to be issued on the basis of the representations made herein all of which the applicant swears to be complete and true.

CONTACT Zoning Administrator Phone: (802) 244-1018

Mailing Address: Waterbury Municipal Offices, 28 North Main Street, Suite 1, Waterbury, VT 05676

Zoning District/Overlay: \MR \DR \DR \DR \DR \DR \DR \DR \DR \DR \D	REVIEW/APPLICATIONS: Conditional Use Site Plan Variance Subdivision: Subdv. BLA PUD Overlay: DDR SFHARRHS CMP Sign Other
Authorized signature:Date:	□ n/a

TOWN OF WATERBURY CONDITIONAL USE INFORMATION

Date:	Application #:
Fees Paid:	(\$15 recording fee already paid)
Parcel ID #:	
Tax Map #:	

This Conditional Use (and Setback Waiver) information sheet supplements the Zoning Permit application. Please provide all of

the information requested on each form. Read the Zoning Regulations and familiarize yourself with the requirements. Failure to provide all the required information will delay the process. Submit one copy of the completed forms and a check payable to the *Town of Waterbury* according to the zoning fee schedule. For questions about the permit process, please contact the Zoning Administrator at 802-244-1018.

PROJECT DESCRIPTION

Brief description of project:	Re-Development of 102 So. Main Street, a 0.66 Acre parcel (Span 696-221-10171) by 102 So, Main Street, LLC
(Book 510, Pages 265 - 267). The parcel Zoning is V	illage Mixed Use Residential with Downtown Design Review and Historic Commercial Overlay / Sub-Districts.
Retain structure office to 2 bdrm Apt. 1st floor and re	tain 2nd floor 1 bdrm Apt. & attached 7 Units (5 - 2 bdrm & 2 - 3 bdrm).

CONDITIONAL USE CRITERIA

Please respond to the following; you may answer on a separate sheet and attach additional pages and supporting materials:

- 1. Describe how the proposed use will not have an undue adverse impact on the capacity of existing or planned community facilities to accommodate it (including roads and highways, municipal water or sewer systems, school system, fire protection services): The two (2) existing and seven (7) proposed residential units will result in 61 total daily trips and will not overwhelm local roads or highways. It is anticipated the project will add 4-8 new students to the Waterbury school district where elementary and middle school enrollment has been stable and high school enrollment has declined (according to the Municipal Plan). Water and sewer allocation has been approved by the Town.
- Describe how the proposed use will not have an undue adverse impact on the character of the area affected as defined by
 the Municipal Plan and the zoning district in which the proposed project is located:
 This parcel is slated for infill development and the proposed project is similar to the approved project on the abutting
 parcel to the north at 100 South Main Street.
- 3. Describe how the proposed use will not violate any municipal bylaws and ordinances in effect:
 Subject to conditional use approval, the proposed project meets the requirements of the municipal bylaws and ordinances
- 4. Describe any devices or methods to prevent or control fumes, gas, dust, smoke, odor, noise, or vibration: N/A. This project will involve standard construction equipment.
- 5. For removal of earth or mineral products which is not incidental to a construction, landscaping, or agricultural operation, a removal project must meet specific conditions outlined within Section 302 of the Waterbury Zoning Regulations. Are the conditions included within the Application Submittals?
 N/A. This project does not involve earth or mineral product removal which is not incidental to construction or landscaping.

CONTACT Zoning Administrator Phone: (802) 244-1018

Mailing Address: Waterbury Municipal Offices, 28 North Main Street, Waterbury, VT 05676

TOWN	OF WA	TERBU	RY				
SITE	ΡΙΔΙ	V RFV	IFW	INFO	RMA	OITA	N

Date:	Application #:
Fees Paid:	(\$15 recording fee already paid)
Parcel ID #:	
Тах Мар #:	

This Site Plan Review information sheet supplements the Zoning Permit Application. Please provide all of the information requested on both forms. Read the Zoning Regulations and familiarize yourself with the requirements. Failure to provide all the required information will delay the process. Submit one copy of the completed forms and a check payable to the Town of Waterbury according to the zoning fee schedule. For questions about the permit process please contact the Zoning Administrator at 802-244-1018.

PROJECT DESCRIPTION

	Brief description of project:	Re-Development of 102 So. M	Main Street, a 0.66 Acre parcel	(Span 696-221-10171) b	v 102 So. Main Street.
--	-------------------------------	-----------------------------	---------------------------------	------------------------	------------------------

LLC (Book 510, Pages 265 - 267). The parcel Zoning is Village Mixed Use Residential with Downtown Design Review and Hitoric Commercial

Overlay / Sub-Districts. Retain structure office to 2 bdrm Apt. 1st floor and retain 2nd floor 1 bdrm Apt. & attached 7 Units (5 - 2 bdrm & 2 - 3 bdrm).

SITE PLAN REVIEW CRITERIA

Please utilize the check list to ensure your proposal addresses each relevant Site Plan Review criteria:

- __ Adequacy of traffic access
- Adequacy of circulation and parking
- X Adequacy of landscaping and screening (including exterior lighting)
- N/A Requirements for the Route 100 Zoning District
- Special considerations for projects bordering Route 2, Route 100, or Interstate 89

SITE PLAN SUBMISSION REQUIREMENTS

Before an application for site plan review is considered complete, the applicant shall file a site plan, clearly drawn to the largest practical scale, showing the following:

- Location and dimensions of lot lines, names of adjacent landowners, all easements, utilities, and existing and proposed structures.
- All access to public streets or roads, parking and service areas, pedestrian walkways, curbs and stormwater drainage.
- Pedestrian and vehicular circulation, including parking lot layout, entrances to structures, signs, and lighting.
- Building elevations and footprints.
- Detailed site grading and landscaping, indicating existing and proposed trees, shrubs, and ground cover.
- Two copies of all plans. П
- For plans larger than 11"x17" please submit a digital plan set in addition to the paper copy (pdf. file format).

CONTACT Zoning Administrator Phone: (802) 244-1018

Mailing Address: Waterbury Municipal Offices, 28 North Main Street, Suite 1, Waterbury, VT 05676

TOWN OF WATERBURY OVERLAY DISTRICT INFORMATION

Date:	Application #:
Fees Paid: _	(\$15 recording fee already paid)
Parcel ID #:	
Tax Map #: _	

This Overlay District information sheet supplements the Zoning Permit Application. Please provide all of the information requested on both forms. Read the Zoning Regulations and familiarize yourself with the requirements. Failure to provide all the required information will delay the process. Submit one copy of the completed forms and a check payable to the *Town of Waterbury* according to the zoning fee schedule. For questions about the permit process please contact the Zoning Administrator at 244-1018.

PROJECT DESCRIPTION

Brief description of project: Re-Development of 102 So. Main Street, a 0.66 Acre parcel (Span 696-221-10171) by 102 So, Main Street, LLC
(Book 510, Pages 265 - 267). The parcel Zoning is Village Mixed Use Residential with Downtown Design Review and Historic Commercial Overlay / Sub-Districts.
Retain structure office to 2 bdrm Apt. 1st floor and retain 2nd floor 1 bdrm Apt. & attached 7 Units (5 - 2 bdrm & 2 - 3 bdrm).

Fill out only the relevant section(s) & utilize the following checklists to ensure your plans include all the required information.

DOWNTOWN DESIGN REVIEW OVERLAY DISTRICT (DDR)

DESIGN STANDARDS:

For Historic Structures (applying to all structures listed on the National Register of Historic Places):

- Original materials or materials typical of the architectural style are preserved or replaced with like materials to the extent feasible and appropriate.
- Historic building features shall be preserved or replicated to the extent feasible and appropriate.

For projects within the Historic/Commercial Sub-District:

- Mew building designs shall reinforce historic streetscape patterns, including orientation and setbacks.
- ✓ New buildings shall maintain overall height, size, massing, scale, and proportions compatible with those of buildings in the vicinity.
- ✓ New additions are designed to complement and be compatible with the original structure.
- ✓ Project design reinforces a pedestrian streetscape.
- ✓ On-site utilities shall be buried and utility boxes are screened from public view if the utilities along the street serving that structure are also buried.
- ✓ Buildings, or portions thereof, having eaves heights of 20feet or less above ground level incorporate moderately to steeply pitched roofs, unless the another roof type is appropriate.

For projects within the Mixed-Use Sub-District:

- Building sites, including road and pedestrian networks, are designed in a manner that is integrated and compatible with adjoining parcels and areas.
- A proposed project located next to or facing a historic structure incorporates similar or complementary building features.
- New buildings are oriented to front upon, and relate both functionally and visually to, primary access roads.
- On-site parking is situated to the rear or on the sides of structures, where feasible and appropriate.
- ☐ The primary facades of principal structures are clearly defined through the placement of one or more prominent entryways, pedestrian walkways, or landscaping features.
- Building facades and rooflines are designed so as to reduce the perceived mass, scale, and uniform impersonal appearance of large buildings and additions, and to provide visual interest.
- Clearly defined pedestrian walkways are provided through parking areas, between buildings, and from public sidewalks to the site.

SUBMISSION REQUIREMENTS:

- ✓ All information required under Site Plan (see Site Plan Application)
- ✓ Proposed architectural elevations (for each exterior wall) showing door and window types and placement, and other exterior details
- ✓ A description of all materials to be used on the exterior of building
- ✓ Photos of the existing building(s) on the site and adjacent and facing parcels
- N/A For demolition of a structure listed on the National Register of Historic Places see additional requirements within the Regulations.

RIDGELINE, HILLSIDE, STEEP SLOPE OVERLAY DISTRICT (RHS)

REVIEW STANDARDS:	SUBMISSION REQUIREMENTS :
For both Minor & Major Development	Projects see Minor Development Projects (1,200—1,499 FIE)
Conditional Use Criteria	□ All information required under Site Plan
For Major Development Projects:	Review (see Site Plan Review Application)
Screening	Completed Conditional Use Application
Access	Major Development Projects (1,500 & up FIE)
Placement of Structures	☐ All information required under Site Plan
Exterior Lighting	Review (see Site Plan Review Application)
Clearcutting and Pre-Development	t Site Preparation
Natural Resources	
Building Design	□ Grading Plan
	□ Visibility Studies
	□ Stormwater Drainage/Erosion Control Plan
	□ Landscape Plan
	□ Access Plan □ Natural Features
SPECIAL FLOOD HAZARD A	REA OVERLAY DISTRICT (SFHA)
DESIGN STANDARDS:	,
All development is reasonably safe fro	om flooding All fuel storage tanks are either elevated or floodproofed.
All substantial improvements and new con	struction (including fuel storage tanks) meet the following criteria:
Designed, operated, maintained, mod	ified and adequately anchored to prevent flotation, collapse, release, or lateral
movement of the structure	
Constructed with materials resistant t	o flood damage
Constructed by methods and practices	s that minimize flood damage
Constructed with electrical, heating, v	rentilation, plumbing and air-conditioning equipment and other service facilities
that are designed and/or located so	o as to prevent water from entering or accumulating within the components
during conditions of flooding	
All new subdivisions and other propos	sed developments that are greater than 50 lots or 5 acres, whichever is the lesser
shall include within such proposal	base flood elevation data. See Regulations for additional subdivision standards.
The fully enclosed areas below the low	vest floor that are useable solely for parking of vehicles, building access, or
storage in an area other than a bas	ement are designed to automatically equalize hydrostatic flood forces on exterior
walls by allowing for the entry and	exit of floodwaters.
A non-residential, appurtenant struct	ure of 500 sf or less need not be elevated to or above the base flood
elevation in this area, provided the	e structure is placed on the building site so as to offer the minimum resistance to
the flow of floodwaters	
In Zones AE, A, and A1 – A30 where	base flood elevations and/or floodway limits have not been determined, new
construction and substantial impro	ovement shall not be permitted unless it is demonstrates additional standards
(see Regulations)	
All new construction and substantial i	mprovements of residential structures within Zones A1-30, and AE must have
the lowest floor of all residential st	ructures (including basement) elevated to at least one foot above the base flood
level.	
All manufactured homes are installed	using methods and practices which minimize flood damage. Manufactured
homes must be elevated on a perm	anent foundation such that the lowest floor of the manufactured home is at least
one foot above base flood elevation	n, and they must be anchored to an adequately anchored foundation to resist
flotation collapse, or lateral moven	
All new construction and substantial i	improvements of non-residential structures within Zones A1-30, and AE shall:
□ Have the lowest floor (including basem	nent) elevated to at least two feet above the base flood level; or
□ Be designed so that below the base floo	od level the structure is water tight with walls substantially impermeable to the
passage of water with structural compo	onents having the capability of resisting hydrostatic and hydrodynamic loads and

effects of buoyancy to a point at least two feet above the base flood level.
 Where a non-residential structure is intended to be made watertight below the base flood level a registered
 professional engineer or architect shall develop and/or review structural design
 Adequate drainage paths shall be required around structures on slopes to guide floodwaters around and away from proposed structures.
 The flood carrying and sediment transport capacity within the altered or relocated portion of any watercourse shall be maintained, and any alteration or relocation shall not result in any decrease of stream stability.
 Bridge and culverts, which by their nature must be placed in or over the stream, must obtain a stream alteration

SUBMISSION REQUIREMENTS:

Plans in triplicate, drawn to scale, showing the location, dimensions, contours, and elevation of the lot; the size and location on the site of existing or proposed structures, fill or storage of materials; the location and elevations of streets, water supply, and sanitary facilities; and the relation of the above to the location of the channel, floodway, and base flood elevation

permit from the Agency of Natural Resources, if required.

- Specifications for building construction and materials, floodproofing, mining, dredging, filling, grading, paving, excavation, or drilling, channel improvement, storage of materials, water supply, and sanitary facilities
- Base flood elevation data for all subdivisions, new construction, and substantial improvements
- The elevation, in relation to mean sea level, of the lowest floor, including basement, of all new construction or substantial improvement of structures
- Where floodproofing is used in lieu of elevation, the elevation, in relation to mean sea level, to which any structure or substantial improvement will be floodproofed

- Where an application requires Board review the application shall include certification by a registered professional engineer or architect demonstrating that the proposed development will not increase base flood elevations more than 0.25 foot
- Certification by a registered professional engineer or architect demonstrating compliance with the elevation requirements
- A description of the extent to which any watercourse will be altered or relocated as a result of the proposed development
- A Vermont Agency of Natural Resources Project Review Sheet for the proposal
- Proposed floodproofing must be supported by a FEMA
 Floodproofing Certificate

CERTIFICATE OF COMPLETION: Upon completing the project the Applicant must apply for and receive a Certificate of Completion to ensure the project conforms to the Special Flood Hazard Area Regulations. See Certificate of Completion Application for additional information.

CONTACT

Zoning Administrator Phone: (802) 244-1018

Mailing address: Waterbury Municipal Offices, 28 North Main Street, Suite 1, Waterbury, VT 05676



O'Leary-Burke Civil Associates, PLC

CIVIL ENGINEERING | REGULATORY AND PERMIT PREPARATION | LAND SURVEYING | CONSTRUCTION SERVICES | LAND USE PLANNING

January 11, 2023

Mr. Neal Leitner Assistant Zoning Administrator 28 No. Main Street, Suite #1 Waterbury, VT 05676

RE:

102 So. Main, LLC

Dear Neal:

We are writing on behalf of 102 So. Main, LLC (c/o Rich Gardner) as a follow-up to the January 4, 2023 continued DRB Hearing which was continued again to January 18, 2023 for the proposed re-development of the 102 So. Main Street parcel.

This letter also follows up on the January 6, 2023 zoom meeting with Steve, You, Rich Gardner and I and a conversation with you on January 10th.

Please find the attached PDF of the revised Site Plan, Sht. 1 for your use and the DRB's use. Based on the input received from the January 6, 2023 Zoom meeting, the Plan changes are as follows:

- 1. Parking / Circulation: The previous nine (9) parallel parking spaces against the proposed sidewalk have been removed. The access has been revised accordingly with six (6) parallel spaces on the opposite (south) side. This eliminates pedestrian / vehicle conflicts and possible parking partially on the sidewalk. This also allows cars to utilize the parallel parking spaces on the way into the Site, with the turn-around being utilized prior to exiting the Site. Two (2) spaces have been added to the back parking lot, now including seven (7) spaces. The thirteen (13) spaces provided meet the thirteen (13) spaces required. While the required parking is met, there are two (2) parallel spaces directly in front of this parcel on the east side of So. Main Street and additional parallel spaces on the westerly side of So. Main Street.
- 2. **Building Coverage:** As stated at the January 4, 2023 Hearing and as shown with the "Project Data" on Plan Sht. 1, the Lot is 0.70 Acres in size. The Lot Coverage calculations were re-visited to ensure that the highest square footage is accounted for, including Building overhangs, steps (excepting the 38 sf front concrete steps), the stairs to Unit 3 based on the stated roof requirement, the 4' x 8' entry porches (also added to the plan) and the two (2) building connections. The sf of the existing building side steps and side

Mr. Neal Leitner January 11, 2023 Page 2

porch were reduced by the building overhang and the building connections and the entry porches were reduced by the 1' building overhangs to not double count those areas. The breakdown is as follows:

•	Existing Structure with Overhangs:	1,643 sf
•	Existing structure side porch:	160 sf
0	Existing structure side steps:	8 sf
•	Covered stairs to 2 nd story of Exist. Structure:	40 sf
•	Roof Connection Unit ½ to 3 – 6:	263 sf
•	Units 3 – 6 with overhangs:	2,808 sf
	Units 3 – 6 to Unit 7 – 9 connection:	168 sf
•	Units 7 – 9 with overhangs:	2,124 sf
•	7 – 4' x 8' Entry Porches:	168 sf
	Total:	7,382 s.f.

7,382 sf / (0.70 Acres x 43,560 sf/Ac) = 24.21% (< 25% max; 7,623 sf)

3. Building Design: Rich Gardner to follow-up.

Rich & Jay intend to be present at the continued January 18, 2023 DRB Hearing. As discussed, I am headed out of State on January 14th and may not have internet service to be present virtually for the January 18th continued Hearing. I trust the above information and the PDF of the revised Plan will suffice as related to non-Building follow-up, should I not be able to attend.

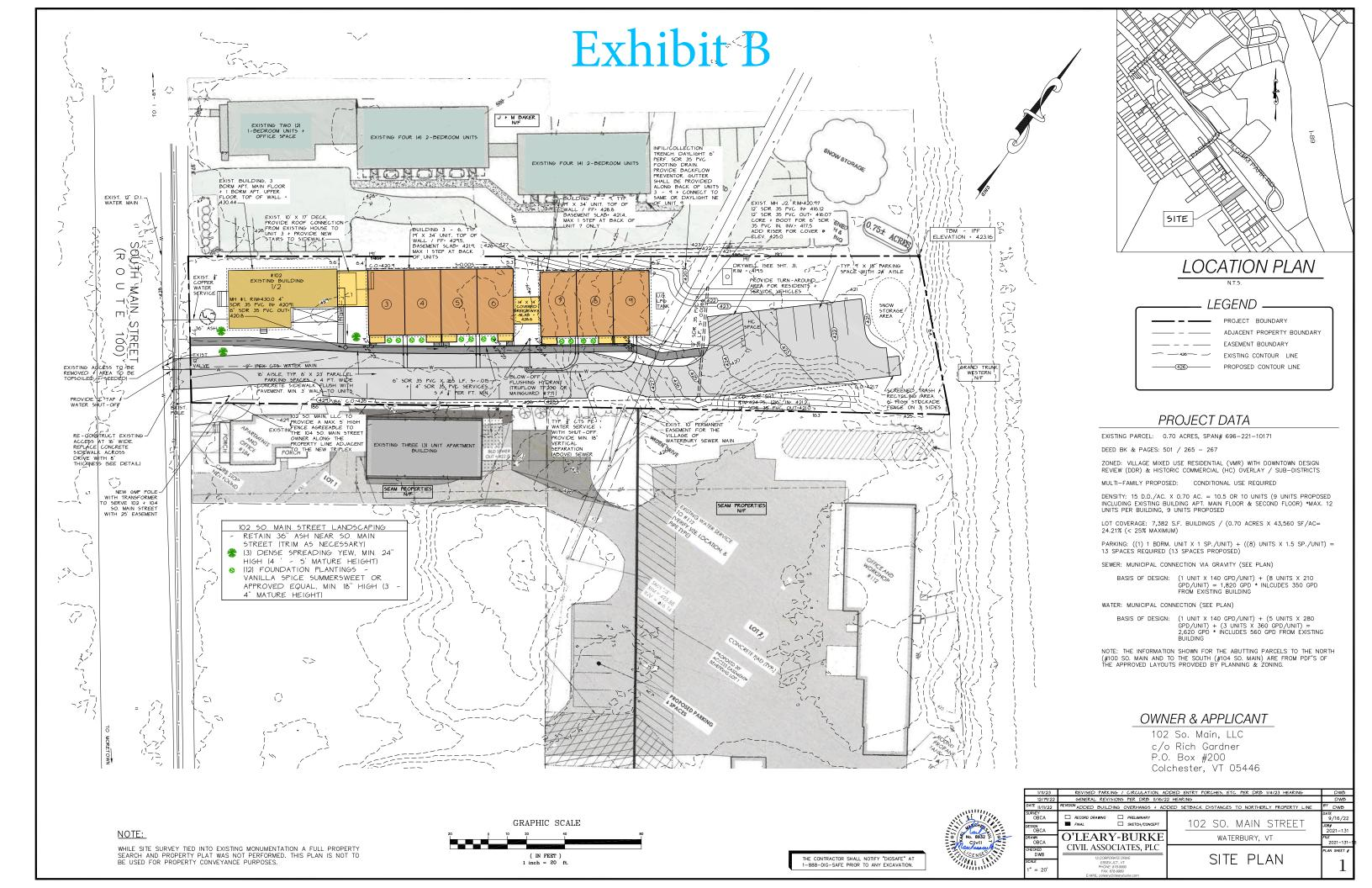
Sincerely,

David W. Burke

Enc.

cc: Rich Garner
Jay McCormack

2021/2021-131/1112023DRBFOLLOWUP





LEFT SIDE ELEVATION

NITC



RIGHT SIDE ELEVATION

Weather Rock Development



STREET SIDE ELEVATION



REAR SIDE ELEVATION





Development

102 South Main Street
Waterbury, VT

Weather Rock



LEFT SIDE ELEVATION



RIGHT SIDE ELEVATION

Weather Rock Development



STREET SIDE ELEVATION





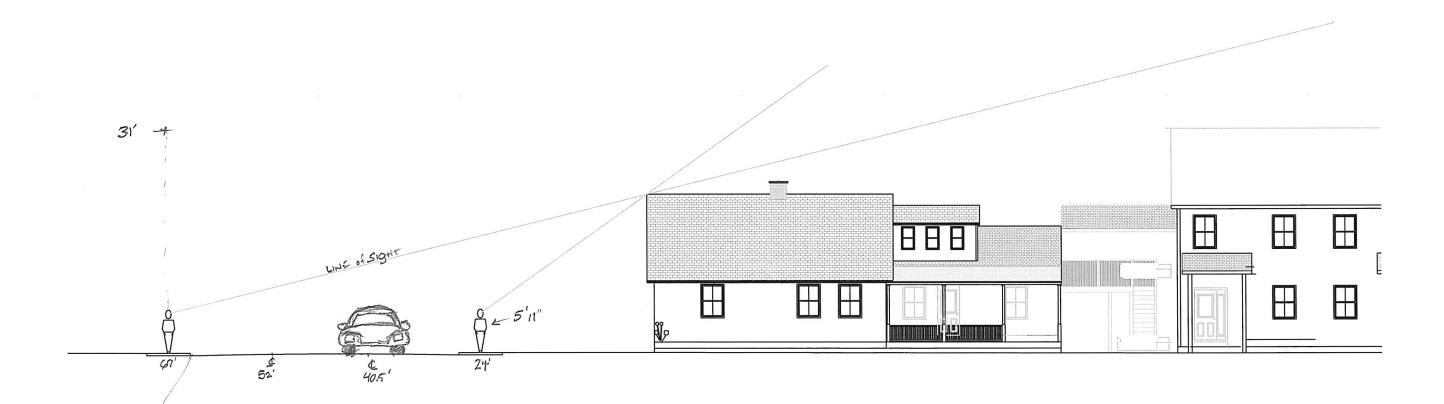


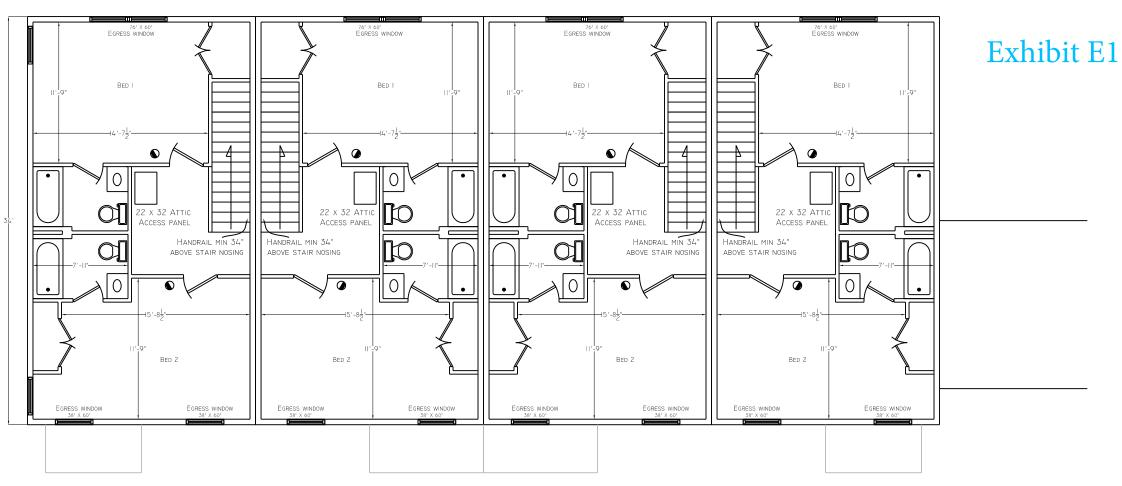
RIGHT SIDE ELEVATION

Weather Rock Development

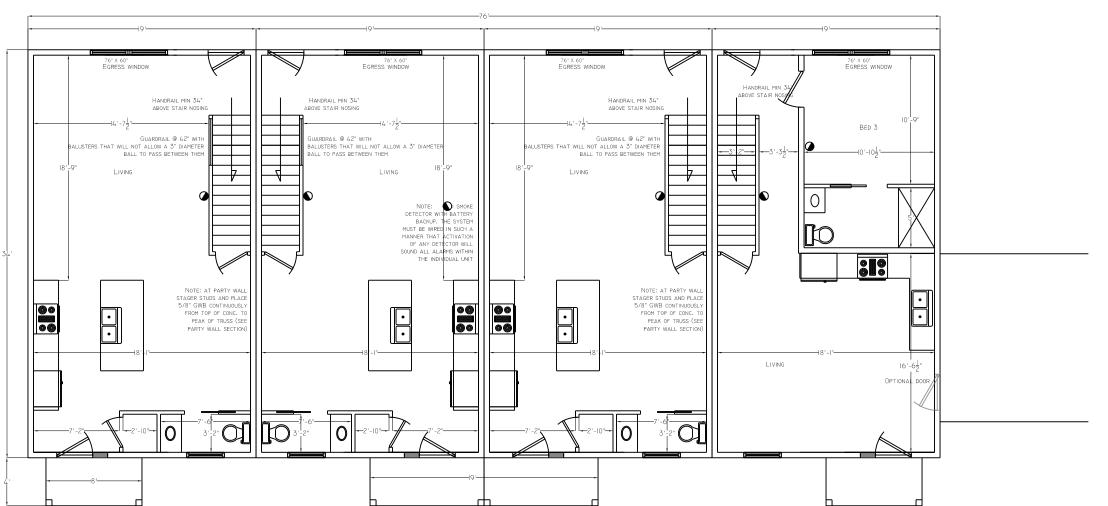
102 SOUTH MAIN STREET
WATERBURY, VT
P.O. BOX 200
COLCHESTER VI 05/4/4
BUS: (802) 598-2953

Exhibit D





SECOND FLOOR PLAN



FIRST FLOOR PLAN

ALL DIMENSIONS ARE APPROXIMATE. ILLUSTRATIONS ARE THE ARTIST'S RENDERING ONLY. CHANGES DURING CONSTRUCTION MAY OCCUR.

Weather Rock Development

WATERBURY, VT

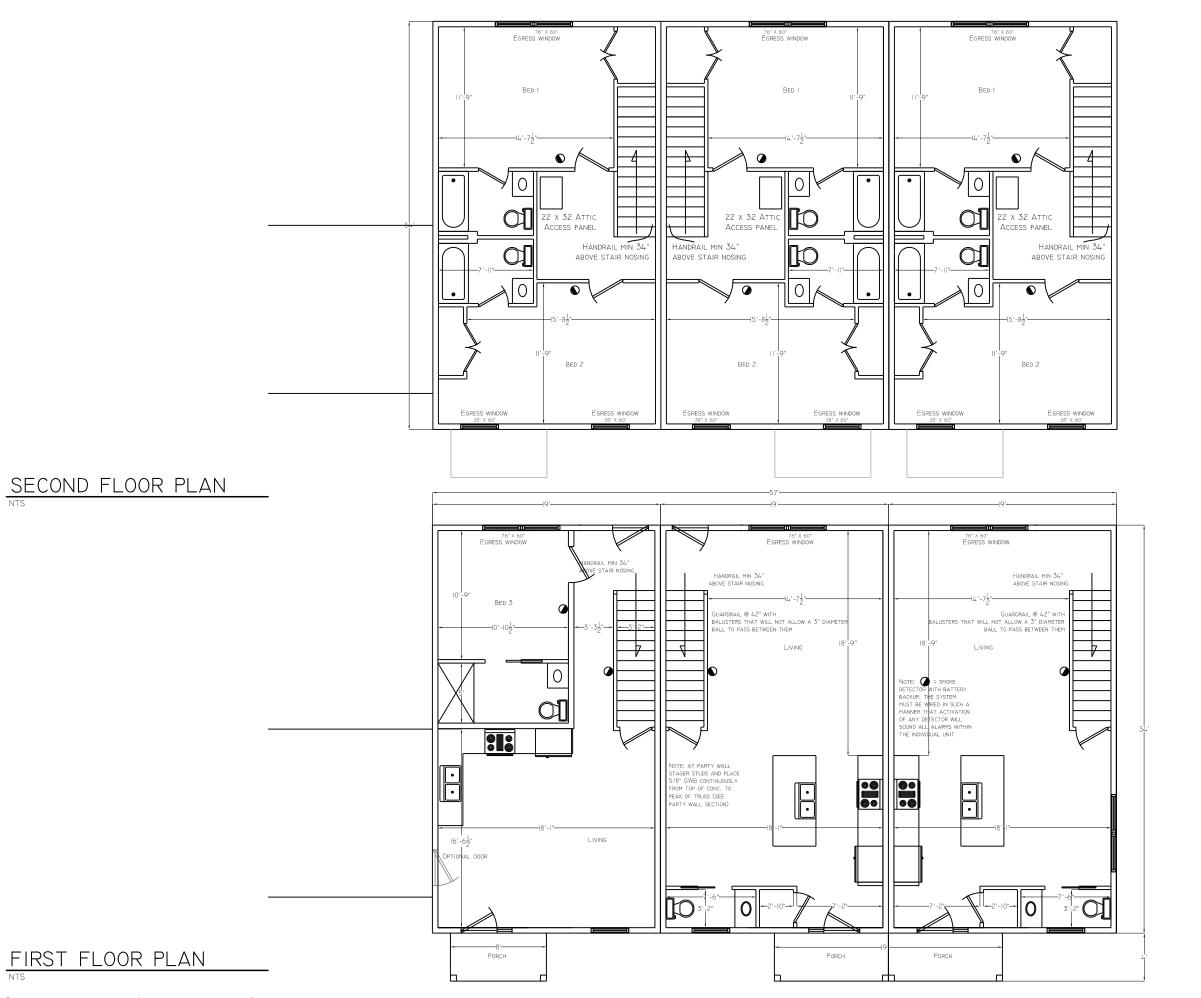
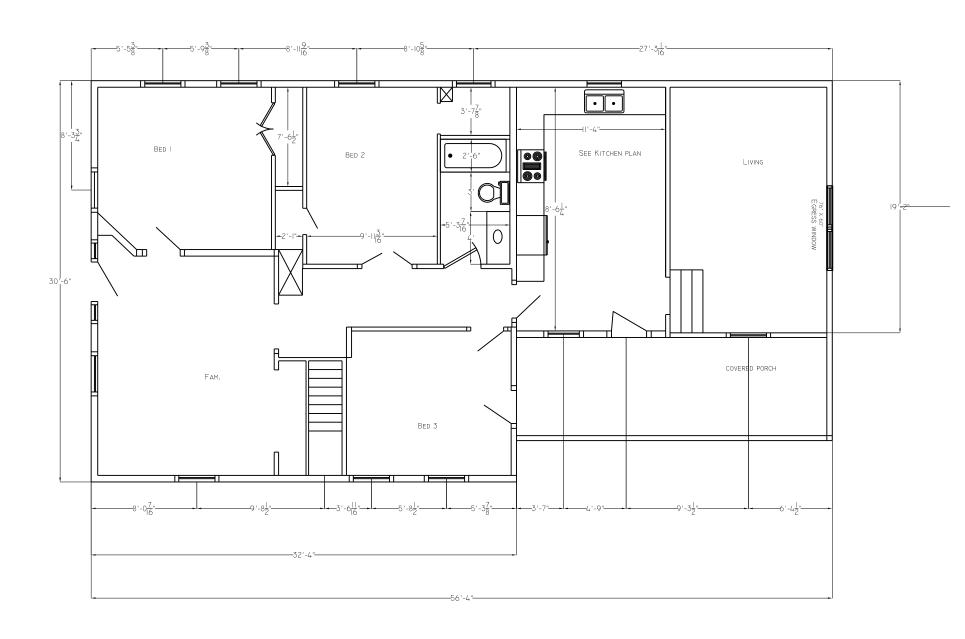


Exhibit E2

Weather Rock Development

FIRST FLOOR PLAN

Exhibit E3



MAIN HOUSE FRIST FLOOR

Waterbury 102 S Main LLC

102 S MAIN ST WATERBURY, VT P.O. BOX 200 BUS: (802) 598-2953

Exhibit F1



102 S MAIN STREET VIEW 1

JRMA design studio architecture - planning - development www.jmadesignstudio.com

DATE: 01 10 2022

PROJECT NUMBER: 2023 - 257

MASSING OF AREA - 102 S MAIN STREET WATERBURY, VERMONT

Waterbury 102 S Main LLC

102 S MAIN ST WATERBURY, VT P.O. BOX 200 COLCHESTER, VT 05446 BUS: (802) 598-2953

Exhibit F2



102 S MAIN STREET VIEW 7

JRMA design studio

DATE: 01 10 2022

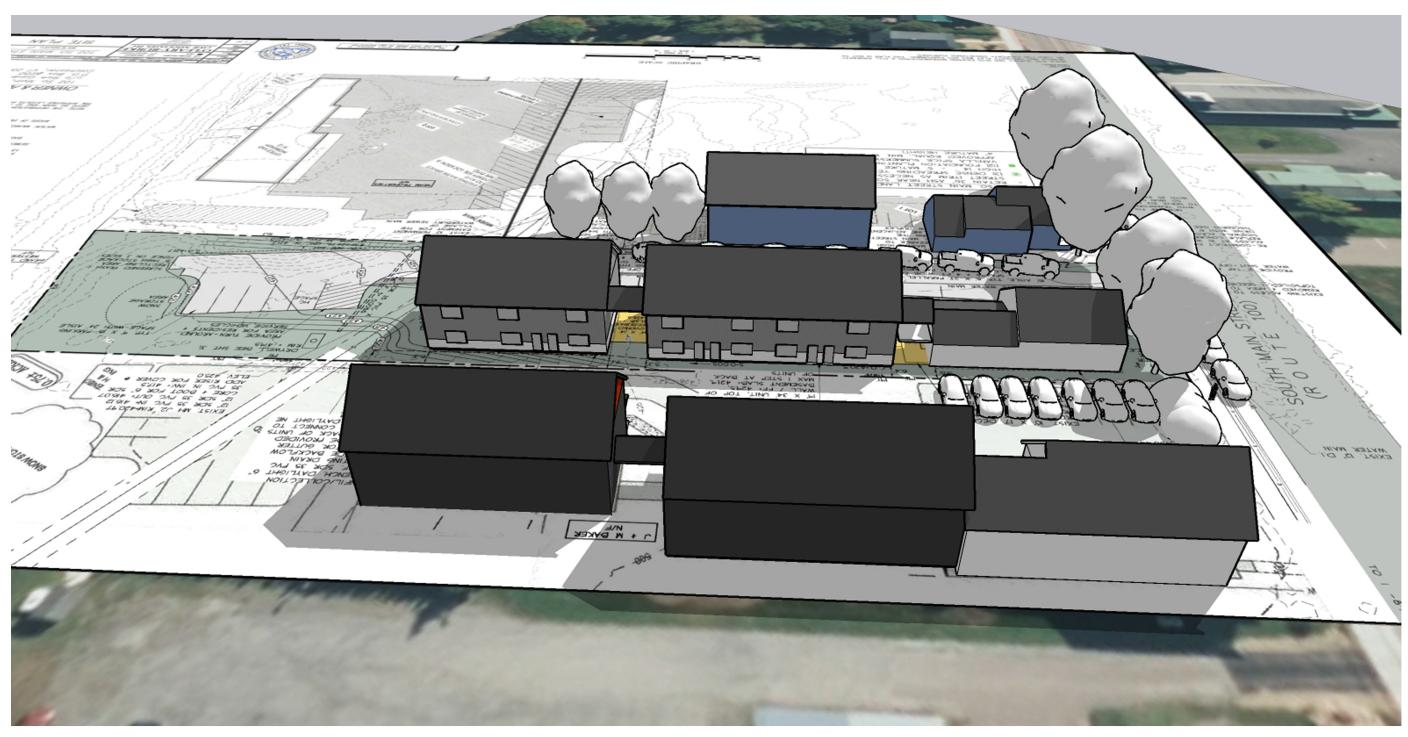
PROJECT NUMBER: 2023 - 257

MASSING OF AREA - 102 S MAIN STREET WATERBURY, VERMONT

Waterbury 102 S Main LLC

102 S MAIN ST WATERBURY, VT P.O. BOX 200 _CHESTER, VT 05446

Exhibit F3



102 S MAIN STREET VIEW 5

JRMA design studio architecture - planning - development www.jmadesignstudio.com

DATE: 01 10 2022

PROJECT NUMBER: 2023 - 257

MASSING OF AREA - 102 S MAIN STREET WATERBURY, VERMONT

Waterbury 102 S Main LLC

102 S MAIN ST WATERBURY, VT P.O. BOX 200 COLCHESTER, VT 05446 BUS: (802) 598-2953



WATERBURY MUNICIPAL OFFICE 802.244.7033 or 802.244.5858 FAX: 802.244.1014

28 NORTH MAIN ST., SUITE 1 WATERBURY, VT 05676 WATERBURYVT.COM

September 1, 2022

102 South Main, LLC C/O Rich Gardner PO Box 200 Colchester, VT 05446

Dear Mr. Gardner,

I have reviewed your application for water and wastewater allocation for your proposed development at 102 S. Main Street. The project includes the addition of 7 residential units to the rear of the existing 2-residential unit structure that fronts on Main Street. There will be a total 9 units in the building with a total of 20 bedrooms

According to our interpretation of the state's Wastewater and Potable Water Supply Rules, dated April 2019, the required wastewater allocation for the 9 units is 1,820 gallons per day (gpd), with 140 gpd allocated to the one-bedroom unit and 210 gpd allocated to the other 8-units.

The required allocation of water capacity is 2,260 gpd. We reads the state's rules to require 140 gpd for the one-bedroom unit, 280 gpd for each of the five 2-bedroom units, and 360 gpd for each of the three 3-bedroom units.

The existing building presently has an allocation of 400 gpd for both the wastewater and water service, as two base units (200 gpd each) have been assigned to the property. Therefore, the proposed development requires 1,420 gpd of additional wastewater capacity and 2,220 gpd of additional water capacity. The Edward Farrar Utility District has adequate reserve capacity in its wastewater and water systems to allow the connection of this proposed project to those respective systems. The connections may be made only after the necessary allocation and meter fees are paid.

The fee for wastewater capacity is \$5.66/gallon allocated and the fee for water capacity, after the application of a 10% discount for current water customers is \$3.38/gallon allocated. It appears the project will require 7 new water meters- one each for the new units. The cost for a meter is \$278.26/meter. The total fee due for the project is \$17,488.62 (1,420 gpd sewer capacity * \$5.66/g)+(2,220 gpd of water capacity * \$3.38/g)+(7 meters * \$278.26/meter). The determination that 7 new meters are necessary assumes the two units in the existing structure will be served by the one meter already existing in the building. If somehow you re-plumb that building to separately meter those units, one additional meter at \$278.26 will need to be purchased.

For now, the number of base charges that will be billed per quarter to this property will be 9 residential charges with one assigned to each unit. The two units in the existing building will

Exhibit G2

receive one charge for water consumption/sewer flow as both likely will be measured by a single meter. The single bill for those units will contain 2 wastewater and 2 water base charges. The current rates for base charges are \$46.20 per quarter for sewer and \$40.80 per quarter for water.

Please understand, the installation of individual meters for these units and the assignment of one base charge per unit in a multi-unit building is not standard practice for the utility district. Base charges are normally determined by dividing the total allocation assigned to a property by 200 gallons and rounding that up to the next whole number. The Utility District's standard practice for calculating the wastewater and water allocations for this building would result in the assignment of 10 sewer units and 14 water units.

I will have to bring this inequity in assignment of base charges to the attention of the elected EFUD Board of Commissioners as the total water/sewer bill for the project will be significantly lower than if billed using our standard practice. I am hopeful I can resolve it with them without having to assign additional units to your property.

Should you have questions, please call me.

Sineerely,

William A. Shepeluk

EDWARD FARRAR UTILITY DISTRICT APPLICATION FOR WATER & SEWER ALLOCATION & CONNECTION

The undersigned hereby requests an allocation of water and/or sewer from the Edward Farrar Utility District and also requests permission to tap into the water and/or sewer system of the District. If necessary a zoning permit cannot be issued until this application has been received and processed by the Edward Farrar Utility District Commissioners. The permit is void in the event of misrepresentation or failure to complete construction within two years of the date of approval.

PROPERTY ADDRESS (Service Lo	ecation): 102 South Main Street
	(Street Name and Number or Subdivision Address and Lot #)
ACCOUNT NUMBER OR TAX PA	DUONE: 907-777-7677
PROPERTY OWNER(S) NAME:	102 Sq. Main, UC EMAIL: Riche living vermant com e/o Rich Gardner 200 Colchester Vr 05446 OX City State Zip
MAILING ADDRESS: P.O. Ba	200 Colchester VT 05446
DESCRIPTION OF PROJECT:	- Pevelopment, total nine (9) residential vits.
DESCRIPTION OF TROSECT,	- restrict the contract of
(X) Residential	() Commercial
9 Number of Units	Office
(Apartments/Separate Living	
Spaces) (1) 16/m t 10 Total # of Bedrooms (5) 2 Bd-n *	Retail Stores/ # of daily employees
Total # of Bedrooms (5) 2 Bdrn 2	Barber Shop/Beauty Salon/ # of daily employees
(SJ S Barry	Barber Snop/Beauty Saiot/ # of daily employees
() Church or Non-Profit	Dental Office/ # of chairs # of employees
Social Clubs	
Kitchen (Y/N)	Doctor's Office/ # of exam rooms # of employees
Total # of dining seats	Restaurant/ # of seats # of employees
*More information may be needed.	Restaurant # of scats # of employees
Please contact the billing department.	Gym or Fitness Facility/ # of daily participants
. 1 11d. R. 11n	
to Includes existing soulding	Other (describe, including daily # of employees and
* Includes existing Building 3 Bdrn. 112 floor 1 1 Bdrn. 2nd floor.	participants):
1 Bdrm. 2nd floor.	
	OWNER: 7/3/2022
SIGNATURE OF PROPERTY	DATE: 15/2012
SIGNATURE OF APPLICANT	DATE: 7/3/7022

The existing building is showing its age with a mix of windows and siding that have been replaced over the years.

The windows are a mix of vinyl and older wooden windows with dark black storms applied over the windows in the Front and South side of the building. The North Side has a similar application with Green storms.



Exhibit G5

The siding on the original building is also a mix of what we assume to be original wood and aluminum siding. The wood siding that can be seen has variations in reveal of 4-1/8" to 4-3/8".





The aluminum siding also had a mix of reveal of 2-7/8" to 3-5/8" See photos below.



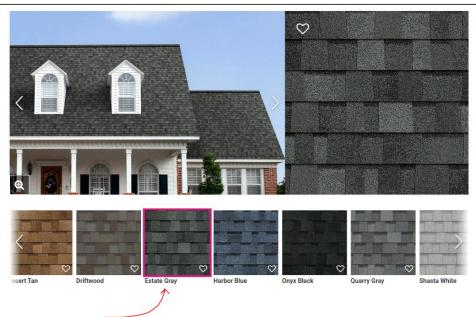
Exhibit G6

We plan to keep and repair the street side of the original building as best we can. This is all wood siding with the lower windows being wood and the upper 2nd story windows a vinyl replacement window inside wooden trim. Both the north and south sides of the property are covered in aluminum siding. Our plan is to remove the old aluminum siding and replace with LP smart wood siding.

Exhibit H1

ROOF

We will be using a Gray shingle from the OwensCorning Duration line its called Estate Gray.



Siding and Trim. **You will see two options for siding so we can have a conversation.

The first is all LP Smart siding.

Our trim product will be white. The siding will be LP Smart siding. The name of our color is Tundra Gray. I will have a sample with me for the meeting.



The 2nd is LP smart with Metal siding on the upper 3/4 of the building. It would also be grey in color Here is a sample of what we were thinking. This also closely matches our neighbor's building material.

Exhibit H2



The windows will be energy-efficient white vinyl with grill styles to match the drawings.

We have removed all exterior lights and will have the recessed lights under the porch.

Let me know if you have any questions!



Exhibit I1

Project:

Fixture Type:

Location:

P5622-20 District

Contact:

District Collection One-Light Medium Wall Lantern

Category: Outdoor

Finish: Antique Bronze (Painted)
Construction: Aluminum Construction



Width: 8 in Depth: 10-1/4 in Height: 8-1/4 in H/CTR: 4-1/8 in

MOUNTING	ELECTRICAL	LAMPING	ADDITIONAL INFORMATION
Wall mounted	Prewired	(1) Medium Base (E26) socket	cCSAus Wet Location Listed
Mounting strap for outlet box included	6 inches of wire supplied	Lamp Type A19	1-year Limited Warranty
back plate covers a standard 4" recessed outlet box: 5.125" W., 0.9375" ht., 5.125" depth	120 V	Incandescent: 100-watt MAX per socket LED: 17.5-watt MAX per socket Fully dimmable with dimmable bulbs.	Dark Sky compliant

Exhibit I2



Surface LED Recessed Lighting Retrofit Kit

· Email a Friend



View Larger

LED Surface Mount Recessed Lighting Retrofit Kits provide an energy efficient alternative to Incandescent lighting.

LED Surface Mount Recessed Lighting Retrofit Kits features include:

- Perfect for Residential and Commerical Installations
- · New DOB (Driver on PCB) Technology
- Can be Installed with 4" Junction Box
- Can be installed in most 5" & 6" Downlights
- · Recessed Cans Simple Screw In Installation Including In-Line Pluggable Disconnect
- Includes Torsion Springs and brackets for Recessed Can Mounting
- Aluminum Housing/Trim Paintable
- TRIAC Dimming
- · Compatible with most LED dimmers
- Dimmable Down to 10%
- · Guaranteed Single Bin Color Consistency with enhanced illumination uniformity
- Input Voltage: 120VAC
- Beam Angle 120°
- Input Current: 0.1 Amps
- Operating Temperature: -31°F to 122°F
- 50,000+ Hour LED Life Expectancy
- IP43 Damp Location Rated
- IC (Insulation Contact) Rated
- · cULus Listed
- 5 year Warranty
- Order Oty of 1 = 1 Piece

Exhibit J

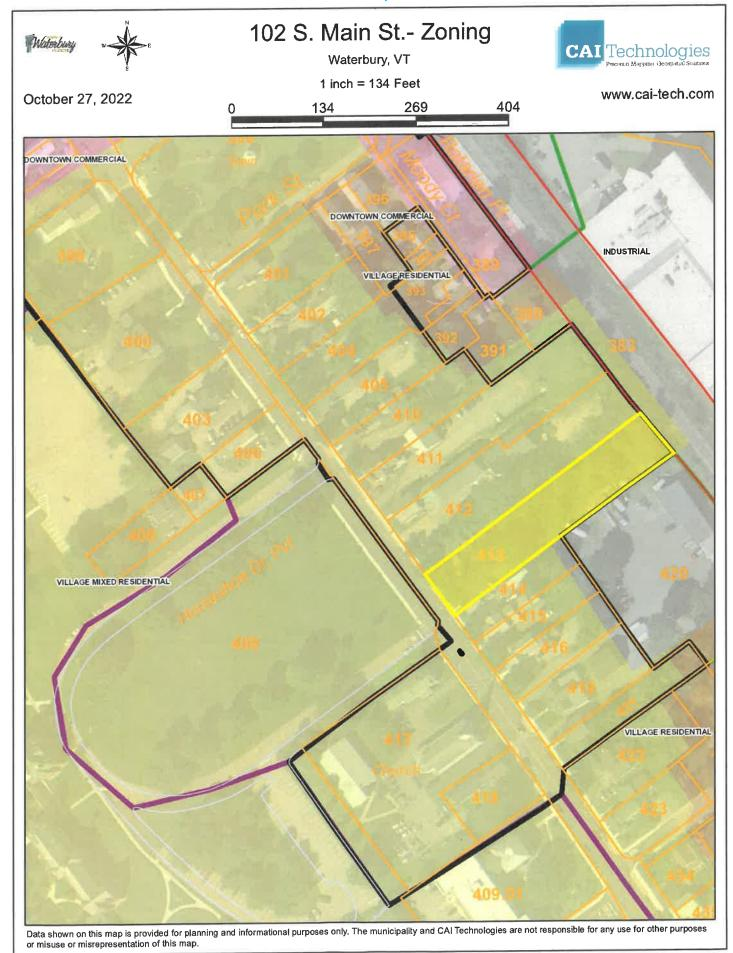


Exhibit K



102 S. Main St.

Waterbury, VT

1 inch = 12037 Feet



www.cai-tech.com

November 3, 2022 0 12037 24074 36111



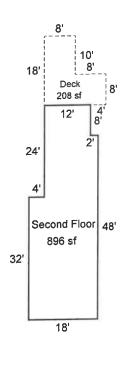
Data shown on this map is provided for planning and informational purposes only. The municipality and CAI Technologies are not responsible for any use for other purposes or misuse or misrepresentation of this map.

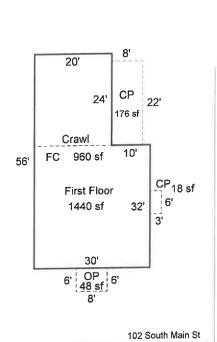
Exhibit L SKETCH/AREA TABLE ADDENDUM

Parcel No 916-0102.V

IMPROVEMENTS SKETCH

	Property Address 102 South Main St				Zip	05676
Ü	City Waterbury	County	Washington	State VT	Ζip	03070
2	Owner					
5	Client Waterbury Board of Listers			51 South Main St		
(1)	Appraiser Name 2008 Waterbury Reappraisal		Inspection Date	Not to be used for other purposes		





	AREA	CALCULATIO	ONS SUMMA	ARY	
Code	Description	Factor	Net Size	Perimeter	Net Totals
1FL1 1FL2 1BS P/P11 P/P12 P/P13 P/P13	First Floor Second Floor FC OP CP CP S1 - Porch 4	1.00 1.00 1.00 1.00 1.00 1.00	1440 896 960 48 18 176 208	172 148 124 28 18 60 68	1440 896 960 48 18 176 208

(Rounded w/ Factors)

Comment Table 2	Comment Table 3

Comment Table 1

Net BUILDING Area

AREA CALCULATIONS

2336